



GEOGRAPHY

BOOKS - FULL MARKS GEOGRAPHY (HINGLISH)

INDIA-LOCATION

Ncert Textbook Questions With Answers

1. Which one of the following latitudinal extent

is relevant for the extent of India's area?

A. $8^\circ 41$ ' $N-35^\circ$ 7 ' N

B. $8^\circ 4$ ' $N-37^\circ 6$ ' N

C. $8^\circ 4'N - 35^\circ 6'N$

D. $6^\circ 45$ ' $N-37^\circ 6$ ' N

Answer: B

View Text Solution

2. Which one of the following countries shares

the longest land frontier with India?

A. Bangladesh

- B. China
- C. Pakistan
- D. Myanmar

Answer: A



3. Which one of the following countries is

larger in area than India?

A. China

B. Egypt

C. France

D. Iran

Answer: A



4. Which one of the following longitudes is the

standard meridian for India?

A. $69^{\,\circ}\,30$ ' E

B. $82^{\,\circ}\,30$ ' E

C. $75^{\,\circ}\,30\,{}^{\prime}E$

D. $90^{\,\circ}\,30$ ' E

Answer: B



5. Does India need to have more than one standard time? If yes, why do you think so?



6. What are the implications of India having a

long coastline?



7. How is the latitudinal spread of India

advantageous to her?

View Text Solution

8. While the sun rises earlier in the east, say Nagaland and also sets earlier, how do the watches at Kohima and New Delhi show the same time?

View Text Solution

Additional Questions With Answers I Multiple Choice Questions

1. Which of the following country is not included in Indian subcontinent?

A. Pakistan

B. Nepal

C. Bangladesh

D. China

Answer: D

Watch Video Solution

2. What is India's position from point of view

of area?

A. Second

B. Fifth

C. Seventh

D. Ninth.

Answer: C

Watch Video Solution

3. How much is the area of India?

A. 328.7 million sq. Km

B. 368.7 million sq. Km

C. 288.5 million sq. Km

D. 338.9 sq. Km.

Answer: A

View Text Solution

4. How much is the longitudinal and latitudinal extent of India?

A. 30 degree

B. 45 degree

C. 36 degree

D. 40 degree.

Answer: A

Watch Video Solution

5. What is the length of India from north to

south?

A. 3214 km

B. 2856 km

C. 2933 km

D. 2850 km.

Answer: A

Watch Video Solution

6. What is the length of India from east to

west?

A. 3214 km

B. 2856 km

C. 2933 km

D. 2850 km.

Answer: C

Watch Video Solution

7. What is the percent share of India's total

area to world's area?

A. 4.50~%

B. 3.20 %

 $\mathsf{C.}\,2.40\,\%$

D. 2.8~% .

Answer: C

Watch Video Solution

8. Himalayas in the north, Hindukush and Sulaiman ranges in the north-west, Purvachal hills in the north-east and by the large expanse of the Indian ocean in the south, it forms a great geographic entity which is called:

A. Continent

B. Subcontinent

C. Indian Subcontinent

D. Strait.

Answer: C

Watch Video Solution

9. What separates India from Srilanka?

A. Gulf of Mannar and Palk Strait.

B. Bay of Hudson

C. Bay of Bengal

D. Bay of Biscay.

Answer: A

Watch Video Solution

10. What is the length of the entire geographical coast of the mainland plus the island groups?

A. 6204 km

B. 6408 km

C. 7517 km

D. 6869 km.

Answer: C



1. What do you mean by Indian subcontinent?

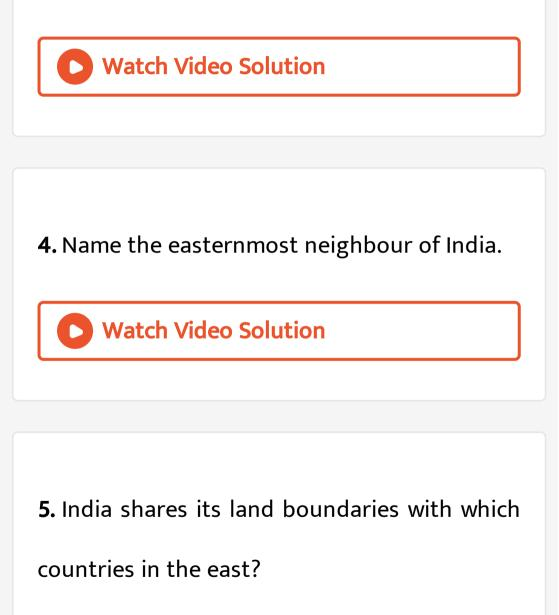
O Watch Video Solution

2. Name the two southernmost neighbours of

India.

Watch Video Solution

3. Name the northernmost neighbour of India.



Watch Video Solution

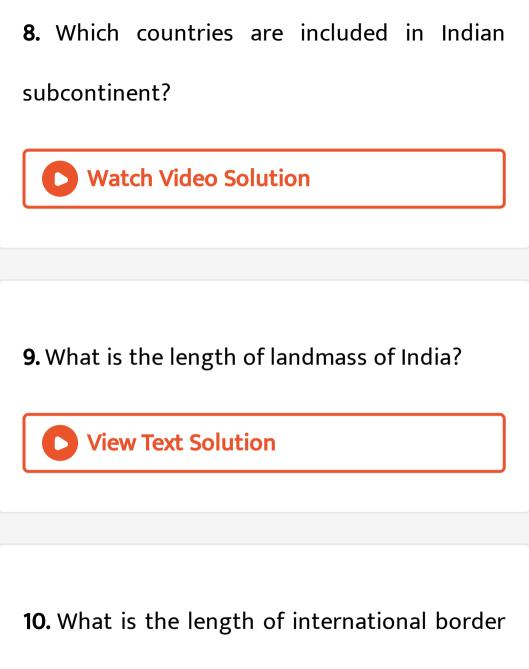
6. Name the countries with which India share

its boundaries in the north-east?

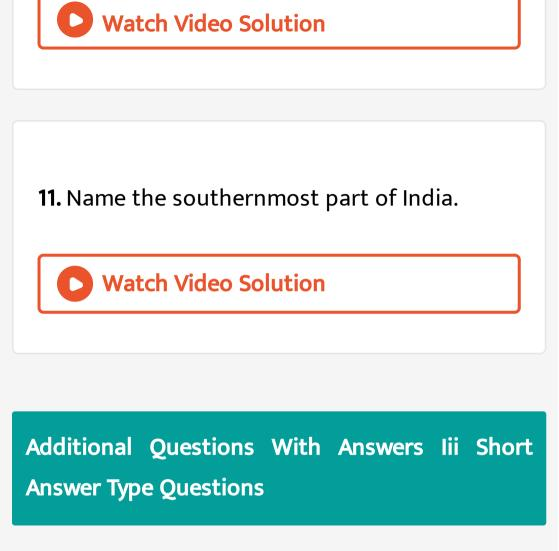


7. India and Srilanka are separated by what?





between India and Pakistan?



1. Why is there a time variation of 2 hours between the easternmost and westernmost part of the country?



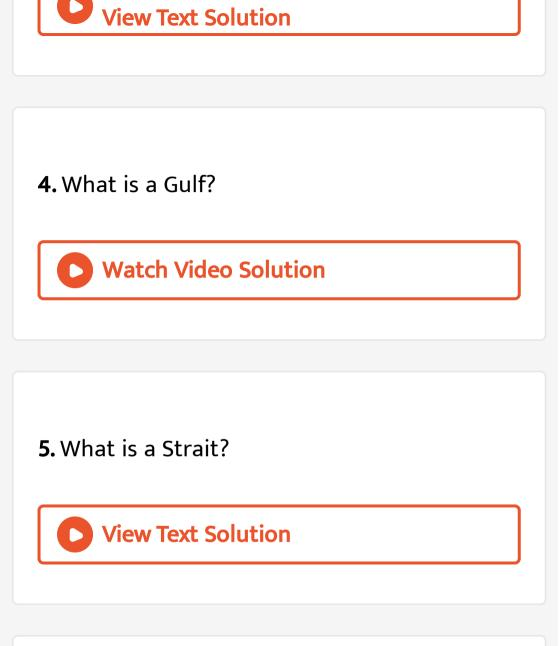
2. What is the size of India with reference to the World? Name the countries larger in area than India? Explain the location of India on the globe?

View Text Solution

3. Explain in detail about the neighbouring

countries of India.





6. What is a Bay?





Additional Questions With Answers Iv Long Answer Type Questions

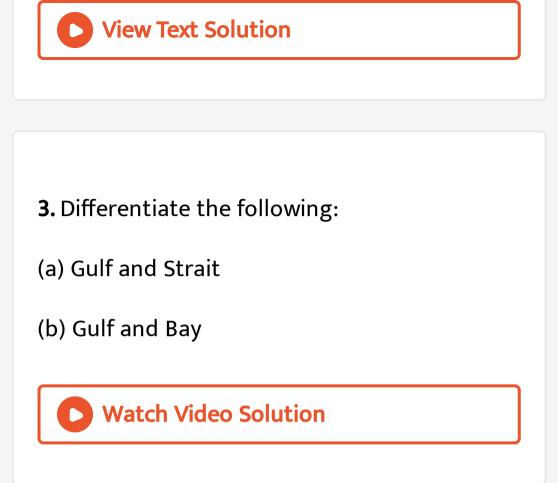
1. Size of India has endowed India with unique

physical diversity. Substantiate.

View Text Solution

2. Explain in detail about size and extension of

India.



Additional Questions With Answers V Hots Questions 1. How much is the longitudinal and latitudinal

extent of India?

Watch Video Solution

2. How much is the longitudinal and latitudinal

extent of India?

Watch Video Solution

3. Why 82°30' E is chosen as the Standard Meridian of our country?
View Text Solution

4. What are the implications of India having

along coastline?

Watch Video Solution

Additional Questions With Answers Vi Map Diagram Based Questions 1. Study the map given below and answer the

questions that follow:



Name the India's neighbouring countries.

View Text Solution

2. Study the map given below and answer the

questions that follow:



Which part of India provides vast coastlinc?





3. Study the map given below and answer the

questions that follow:



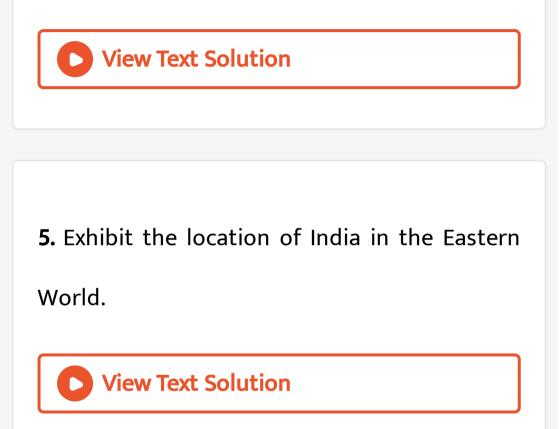
Which stale lias been bifurcated in 2019?

View Text Solution

4. By referring to the physical map of India describe the physical variations which you would come across while travelling from

Ladakh to Kanniyakumari and from Jaisalmer in

Rajasthan to Imphal in Manipur.



6. Locate the states and union territories which share borders with neighbour countries

(reference to map of India):

(a) Pakistan

(b) China

(c) Bhutan

(d) Bangladesh

(e) Myanmar

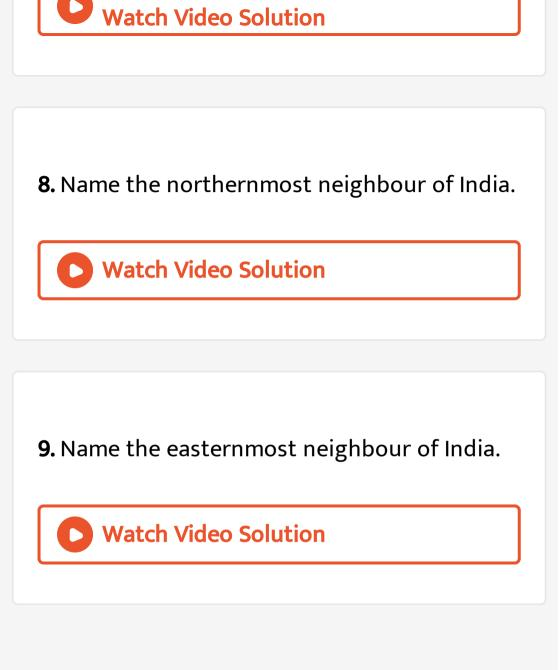
(f) Nepal

View Text Solution

7. Name the two southernmost neighbours of

India.





10. On a political map of India locate

The countries with which India shares its boundaries in the northwest?

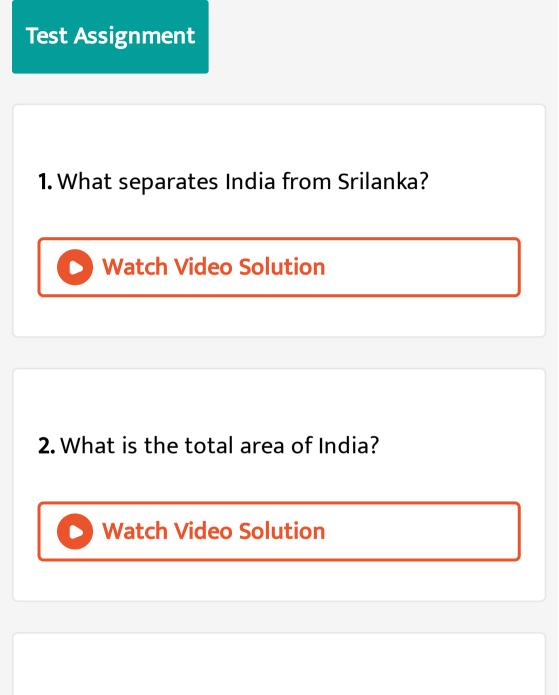


11. On a political map of India locate

The countries with which India share its

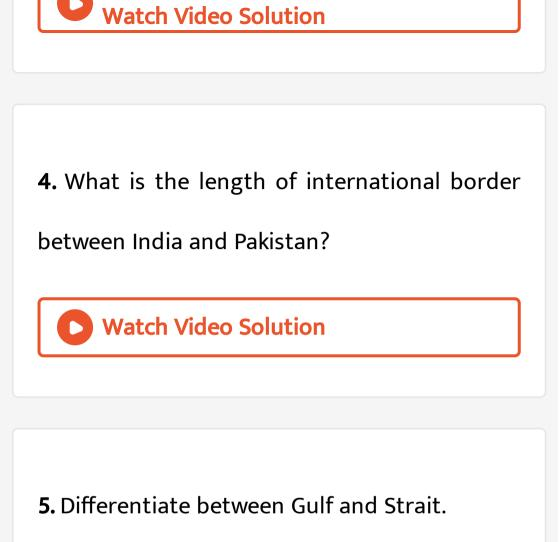
boundaries in the northeast?

View Text Solution



3. Name the southernmost part of India.





Watch Video Solution

6. How much is the longitudinal and latitudinal

extent of India?

Watch Video Solution

7. Explain about India and its neighbours.

Watch Video Solution